

Charlestown Neighborhood Council Meeting

October 18, 2011

Presented by:

CITY OF BOSTON

Boston Transportation Department

Tetra Tech Rizzo
The Cecil Group
Brown Richardson & Rowe
Jacobs Engineering Group







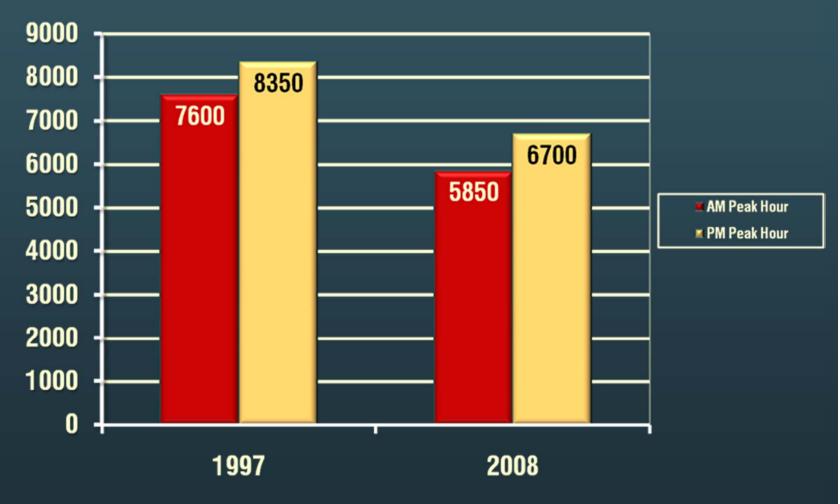
Sullivan Square and Austin Street

- Existing Traffic Problems
- Proposed Solutions



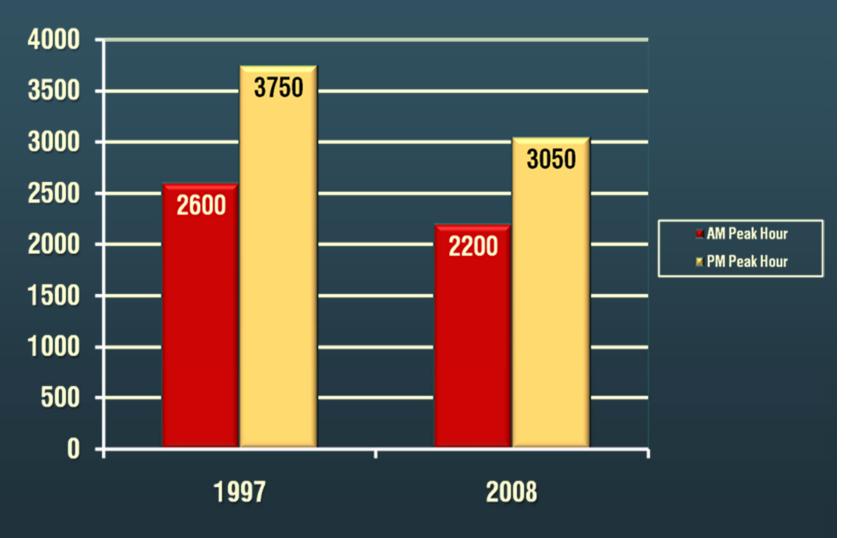


Sullivan Square – Existing Traffic Volumes





Austin Street – Existing Traffic Volumes



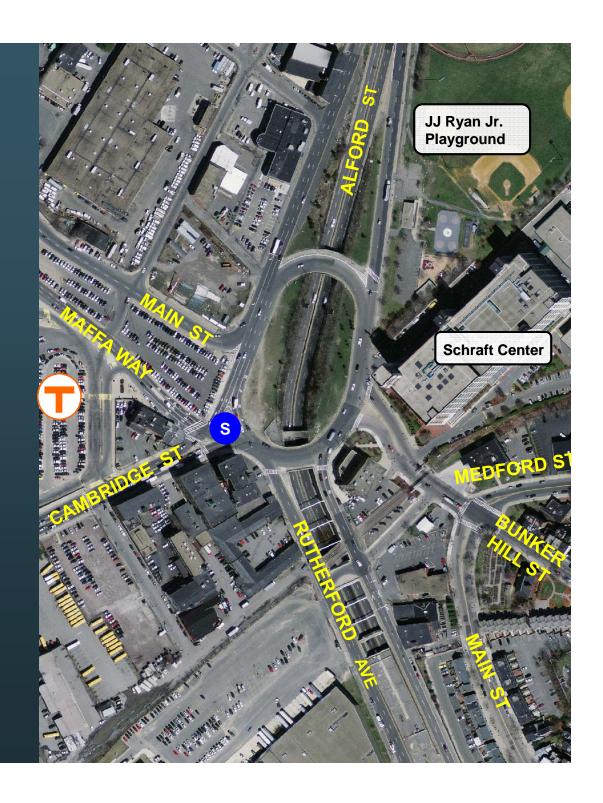


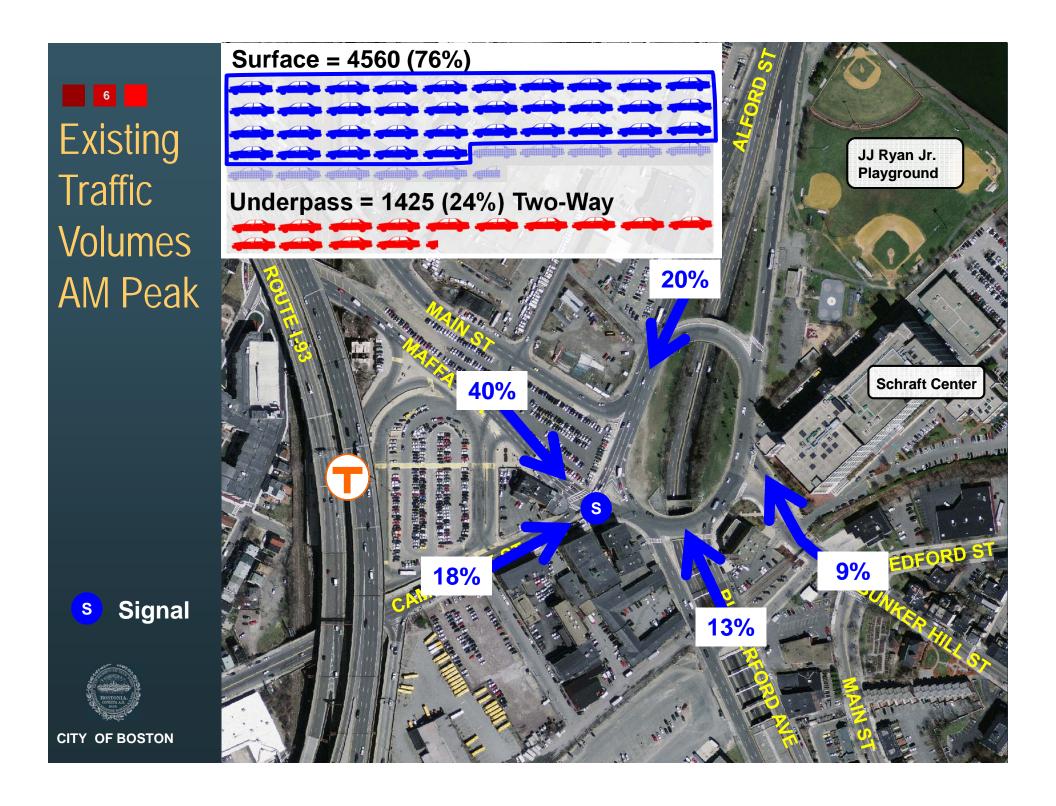


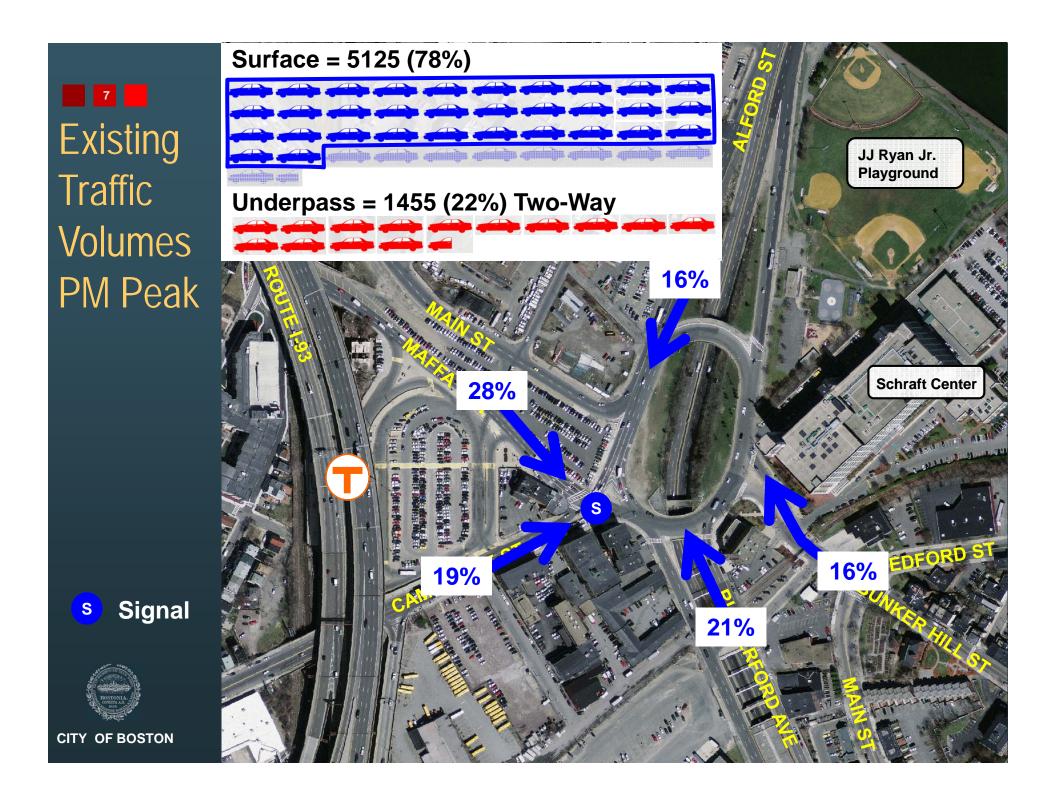
Sullivan Square – Existing Problems

- Concentration of traffic at existing signal
- 2. Poor rotary geometry and high volume of circulating traffic
 - s Signal



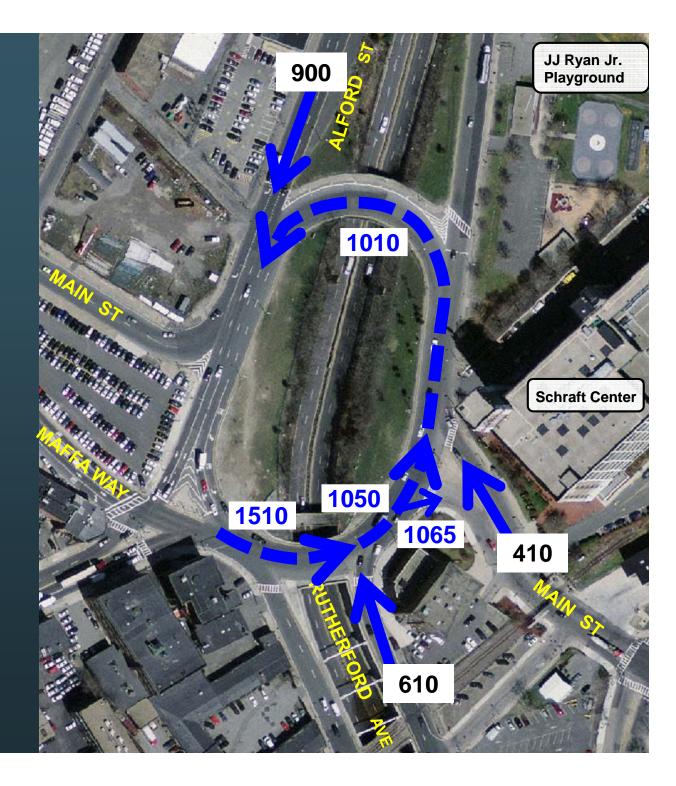






Sullivan Square –

AM peak hour rotary volumes

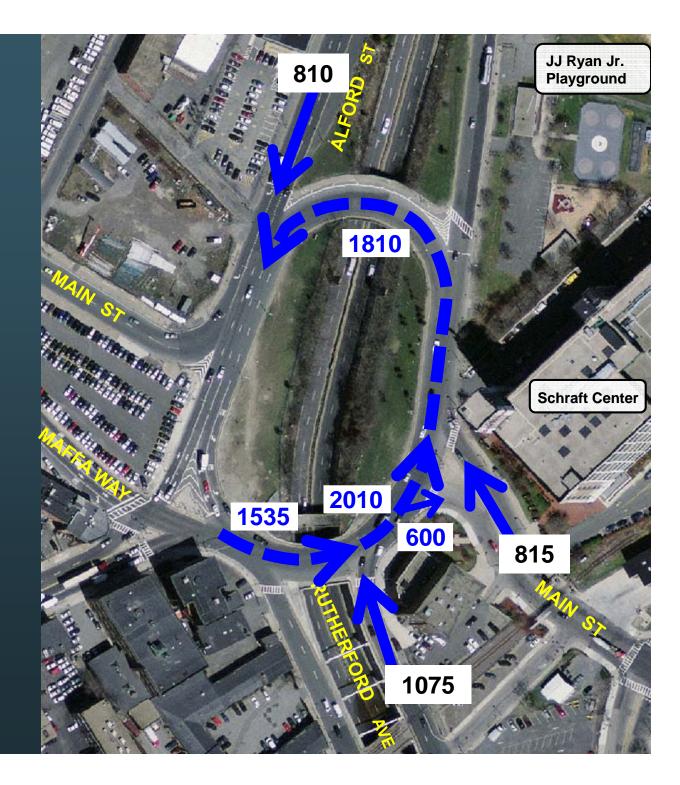






Sullivan Square –

PM peak hour rotary volumes





Sullivan Square – Proposed Solutions

- Create street grid system to better organize traffic flows
- 2. Create new connections to disperse traffic through the new grid

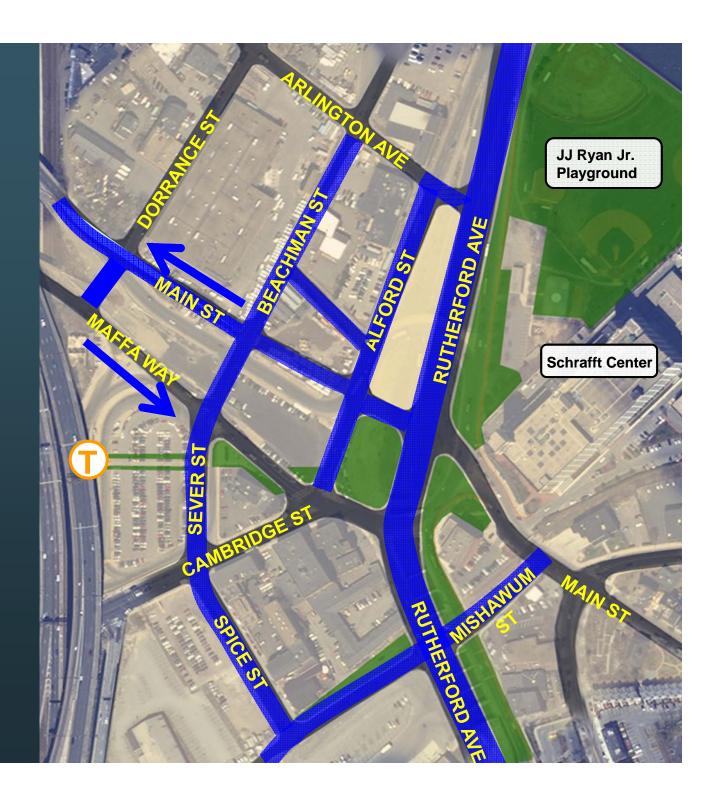






Sullivan Square - Surface Option

Construct new streets and new connections





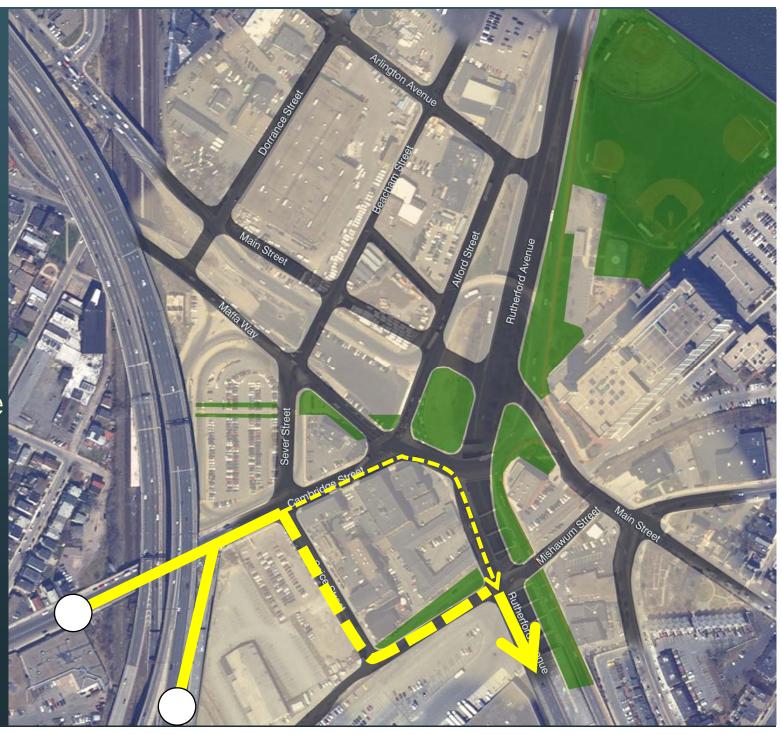
2030 Traffic Projections

- 2008 Traffic Counts
- Increase by 5% to account for regional growth and redevelopment in the Rutherford Avenue corridor
- Add in traffic from proposed Assembly Square Project in Somerville (including IKEA)
- Re-assign traffic based on likely travel paths through new roadway network



Sullivan Sq. Surface Option –

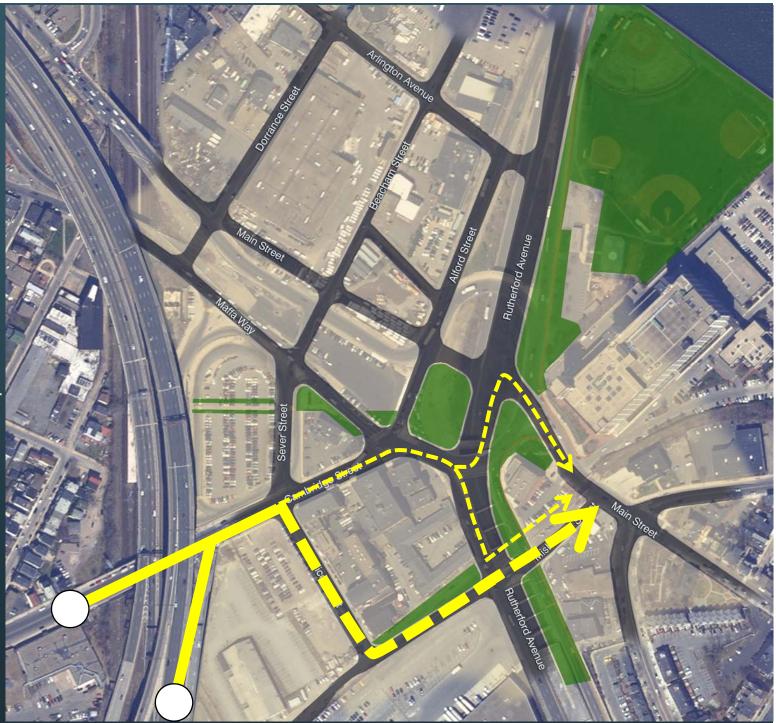
Cambridge St. & I-93 NB offramp to Rutherford Ave SB





Sullivan Sq. Surface Option –

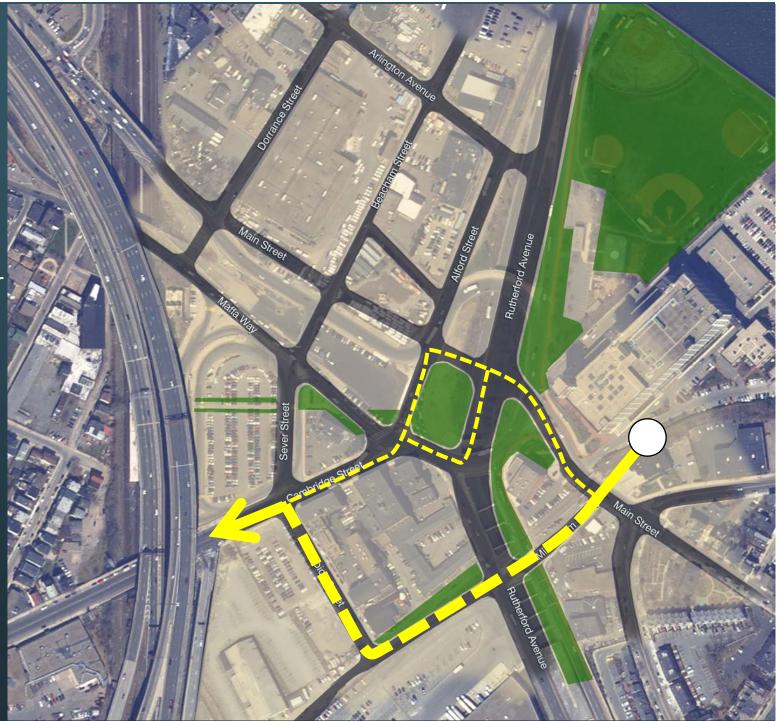
Cambridge St. & I-93 NB offramp to Schrafft Center





Sullivan Sq.
Surface
Option –

Schrafft Center to Cambridge Street (Somerville)





Sullivan Sq.
Surface
Option –

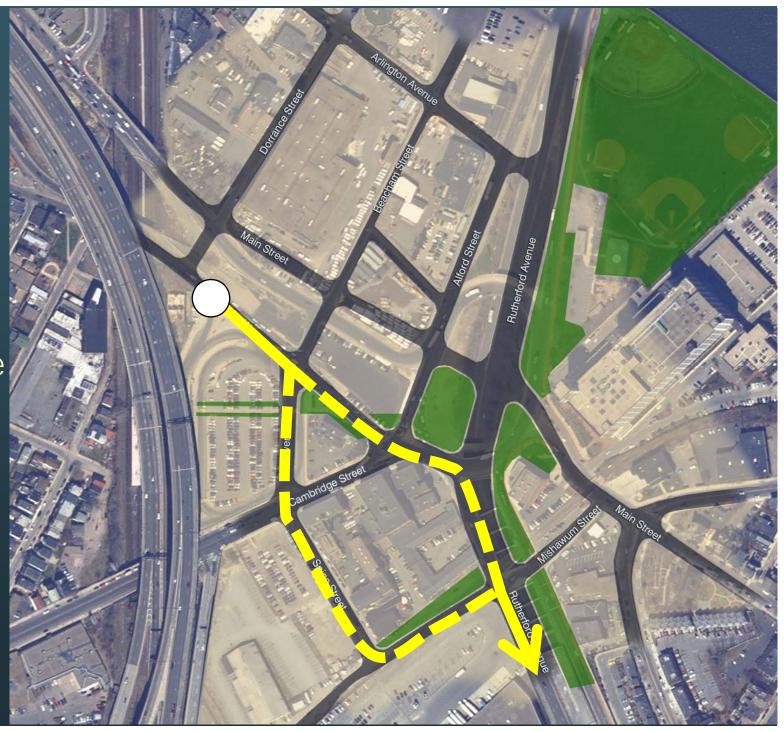
Schrafft Center to I-93 NB and Route 99 (Everett)





Sullivan Sq.
Surface
Option –

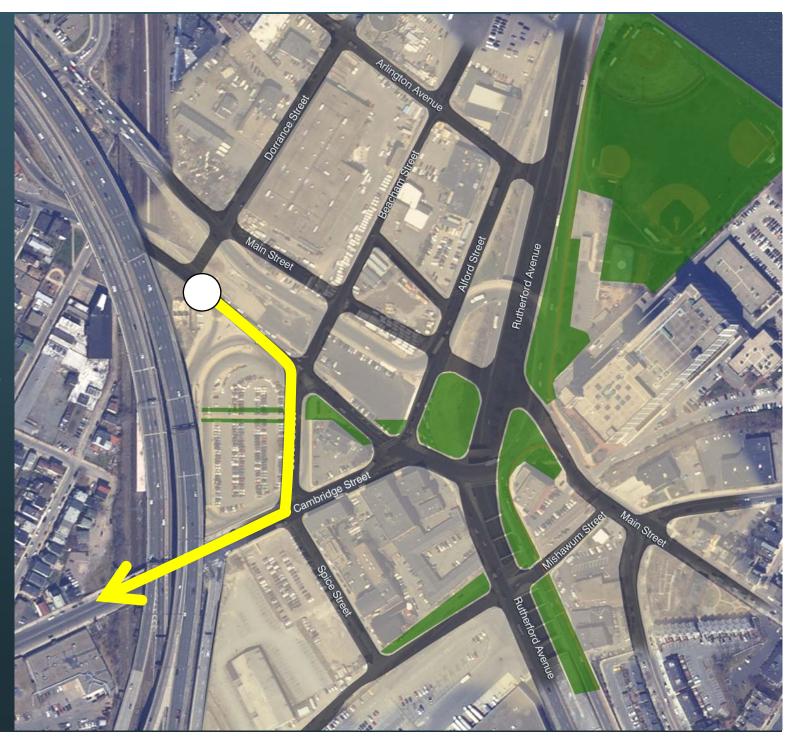
I-93 SB offramp to Rutherford Ave SB





Sullivan Sq.
Surface
Option –

I-93 SB offramp to Cambridge St. (Somerville)







Sullivan Square - Surface Option

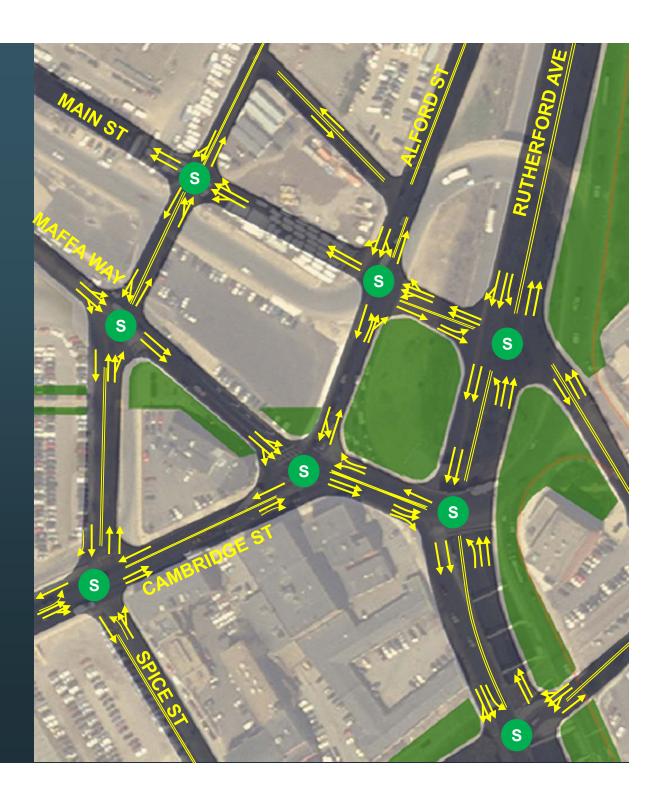
Provide sufficient lanes to handle the traffic

Install coordinated signals system for facilitate traffic flows





Signal





Sullivan Square - Surface Option



Surface Traffic

Former Underpass traffic



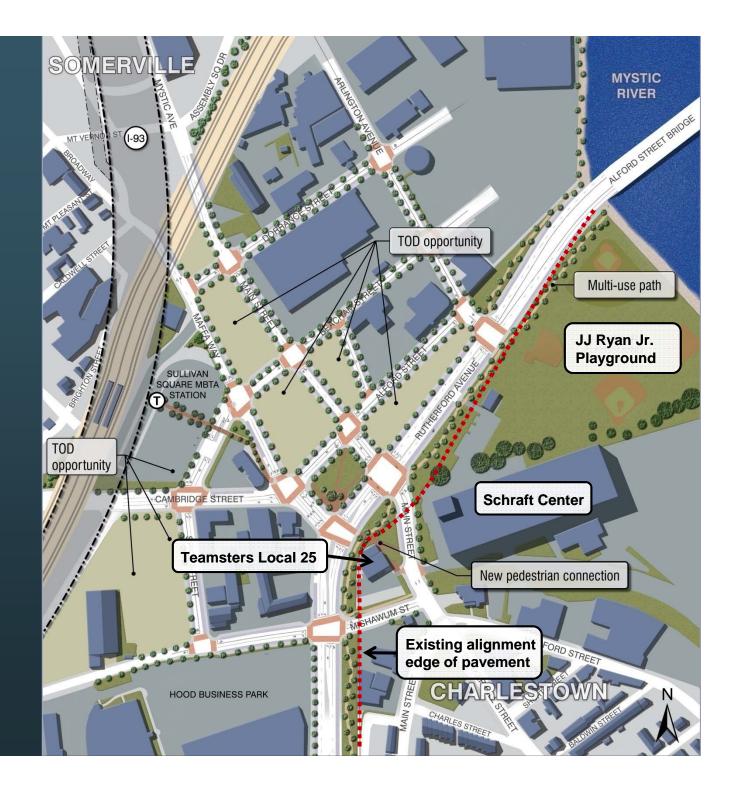


Signal



Sullivan Square Surface Option

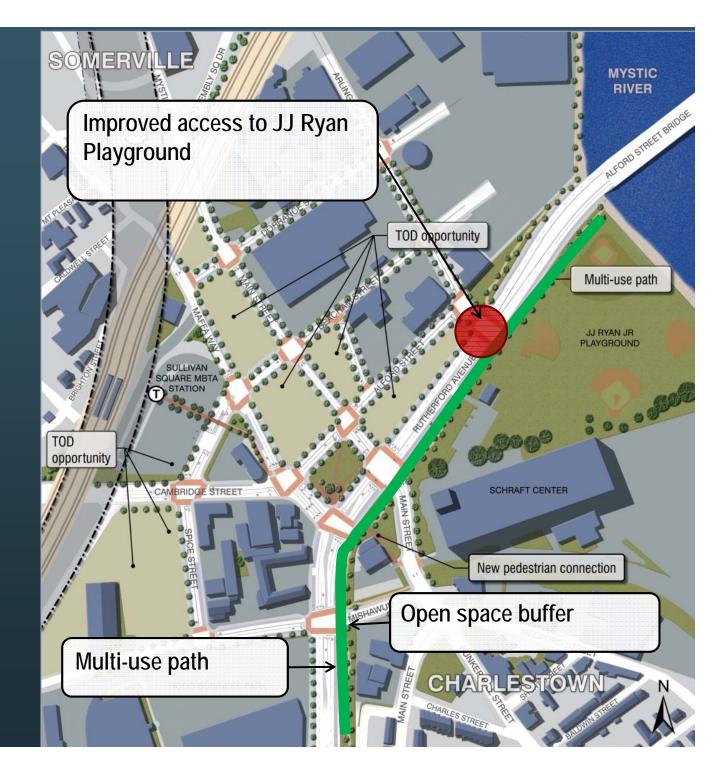
Open Space Opportunities





Sullivan Square: Rendered Site Plan

Surface Option













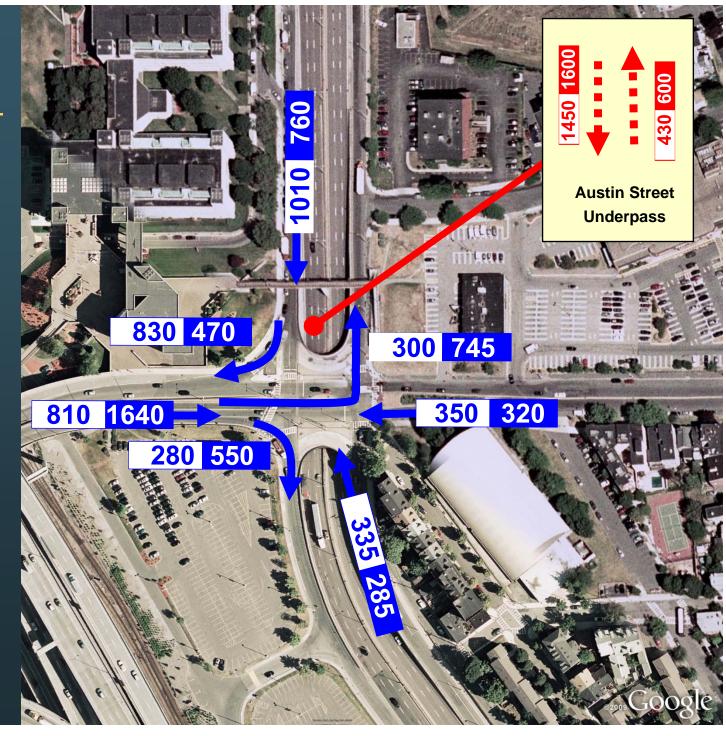
Austin Street – Existing Problems

- 1. High volume of traffic turning left from Gilmore Bridge to Rutherford Ave. NB
- Pedestrian "unfriendly"
 environment 3 separate Ped
 crossings from neighborhood
 to MBTA Station.





Austin Street – Existing Peak Hour Volumes

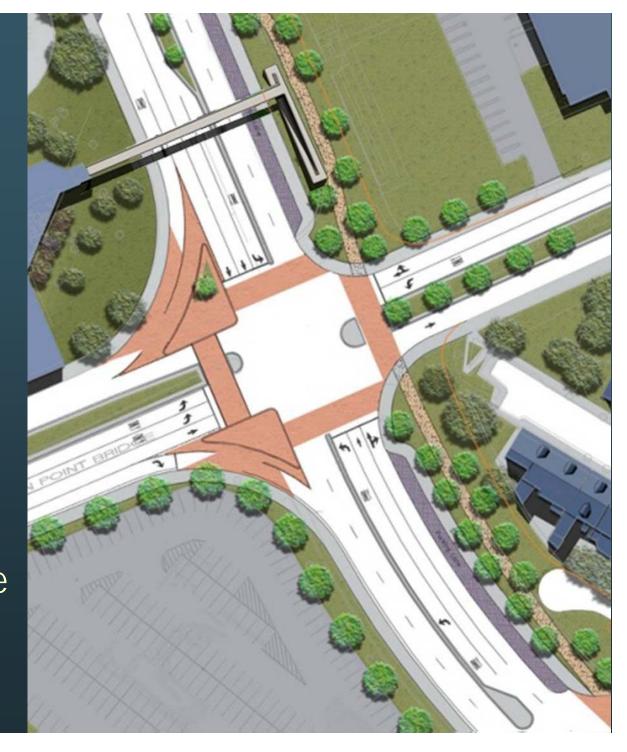


LEGEND AM PM



Austin Street – Surface Option

- Provide more capacity (lanes) for critical movements
- 2. Improve pedestrian safety by reducing number of crossings & shortening distance

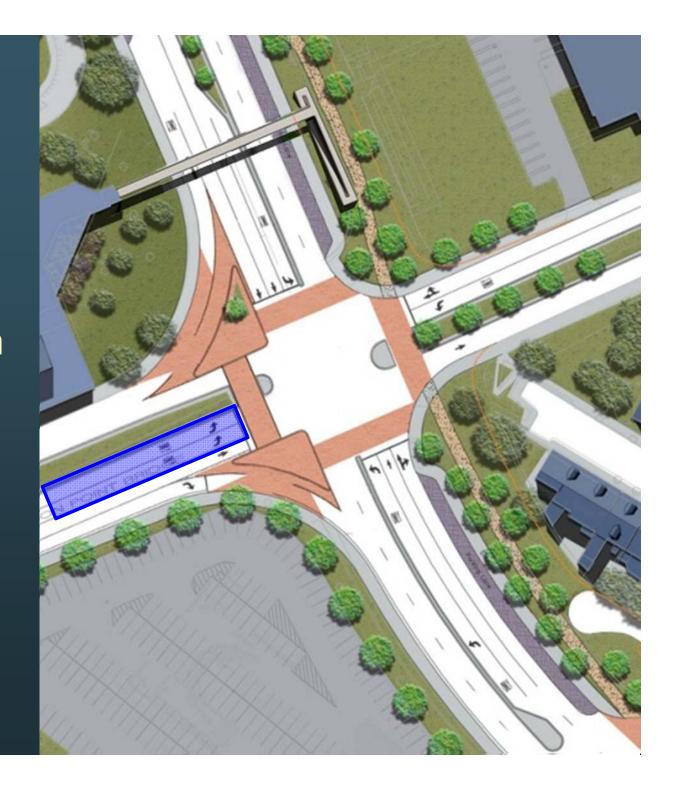






Austin Street – Proposed Solutions

- 2 left turn lanes from Gilmore Bridge
- Total of 13 lanes will be provided

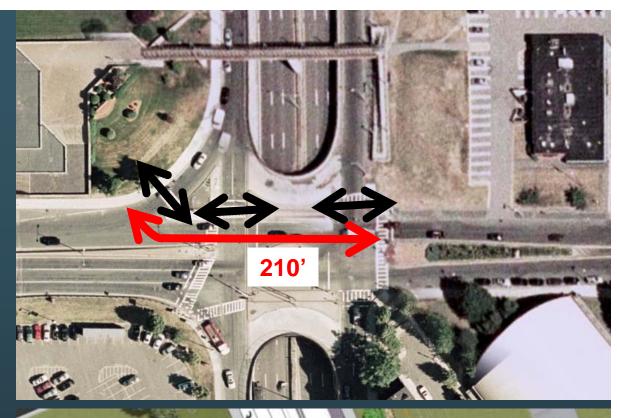


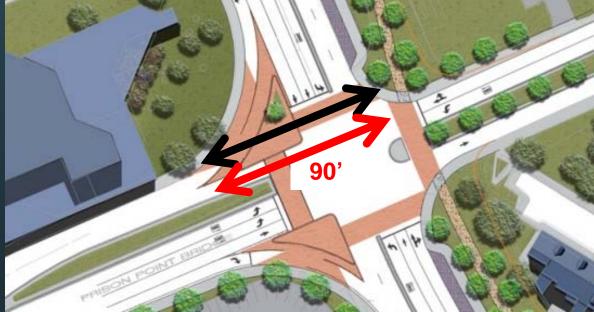




Austin Street – Proposed Solutions

- 1. Reduce crossings from 3 to 2
- Reduce crossing distance from 210 feet to 90 feet









City Square Area – Proposed Improvements





City Square – Proposed Improvements





CITY OF BOSTON

Charlestown Neighborhood Council Meeting

Discussion

Presented by:

CITY OF BOSTON

Boston Transportation Department

Tetra Tech Rizzo
The Cecil Group
Brown Richardson & Rowe
Jacobs Engineering Group



