Option B: Lynde Street Area

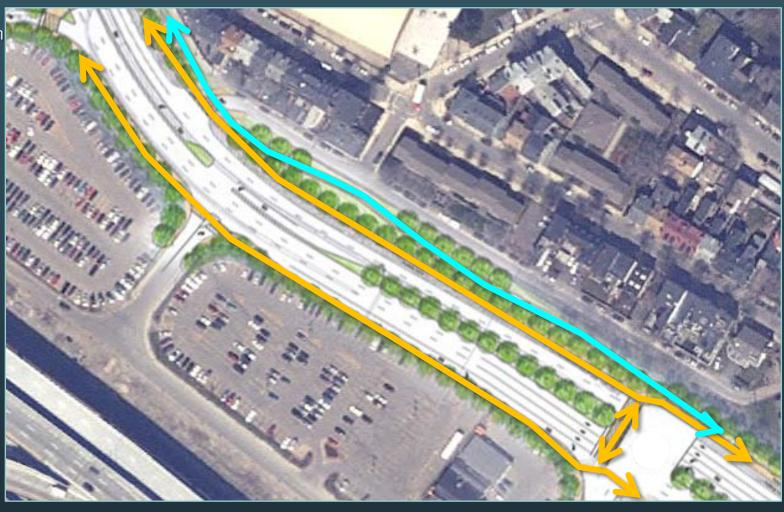




Option B: Lynde Street Area

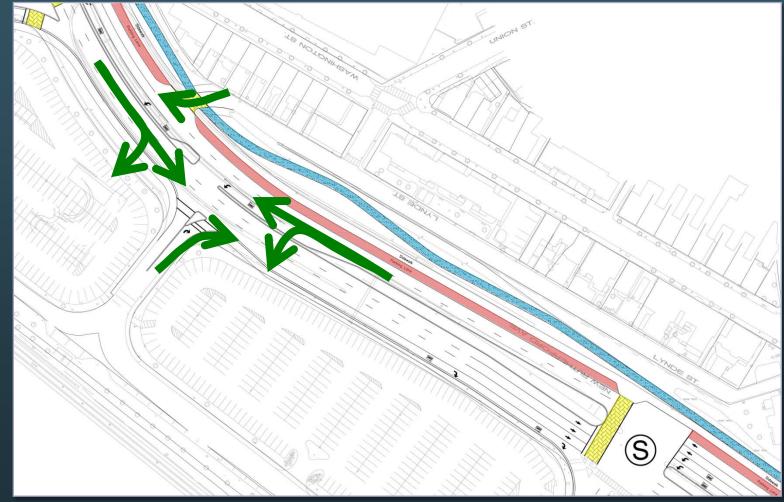
Pedestrian connection

Bike connection



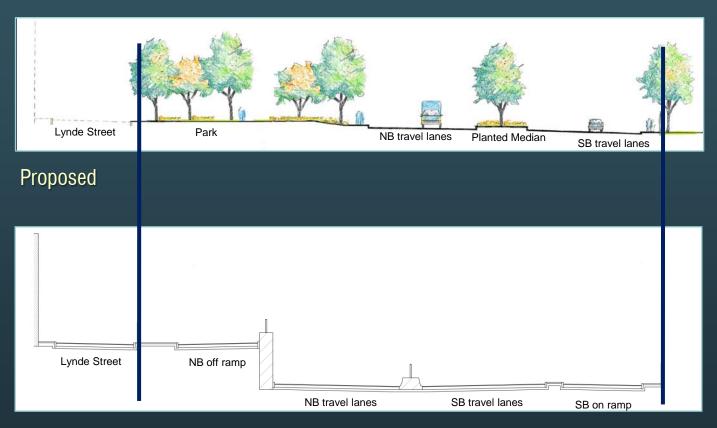


Option B: Lynde Street Area





Option B: Street Cross Section at Lynde St. Looking South



Existing



Option B: Austin Street Area



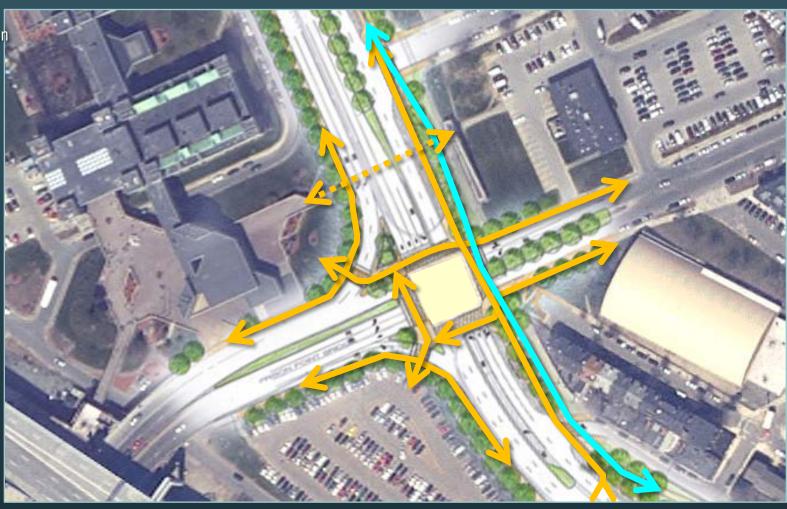
Option B: Austin Street Area

Pedestrian connection



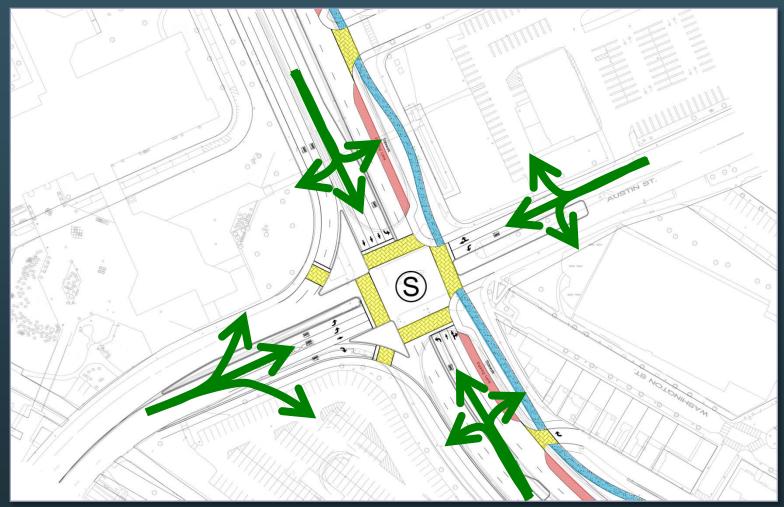
Bike connection



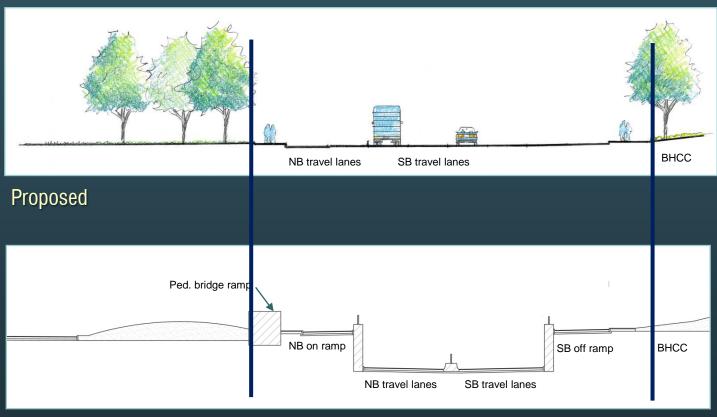




Option B: Austin Street Area



Option B: Street Cross Section North of Austin St. Looking South







Option B: Bunker Hill CC Area



Option B: Bunker Hill CC Area

Pedestrian connection

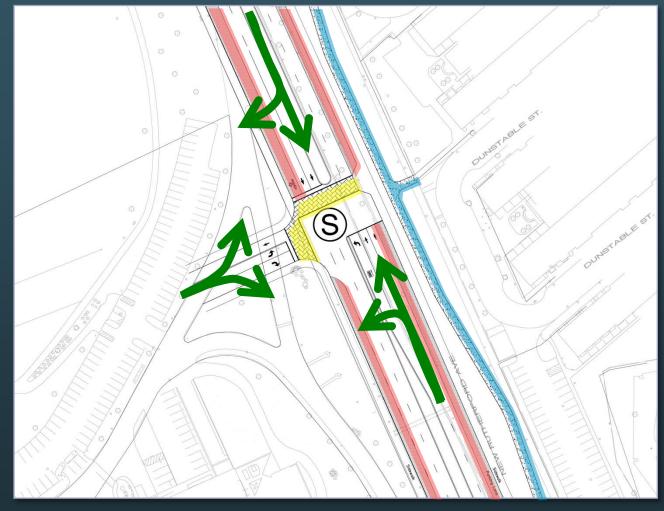


Bike connection





Option B: Bunker Hill CC Area



Option B: Essex Street Area



Option B: Essex Street Area

Pedestrian connection

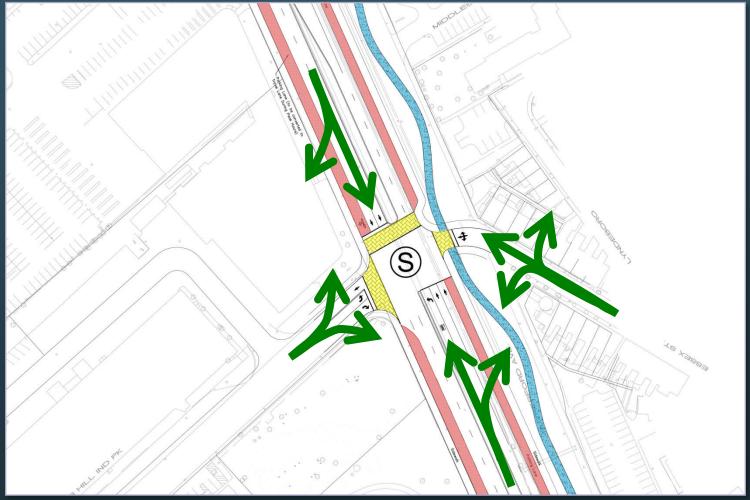


Bike connection

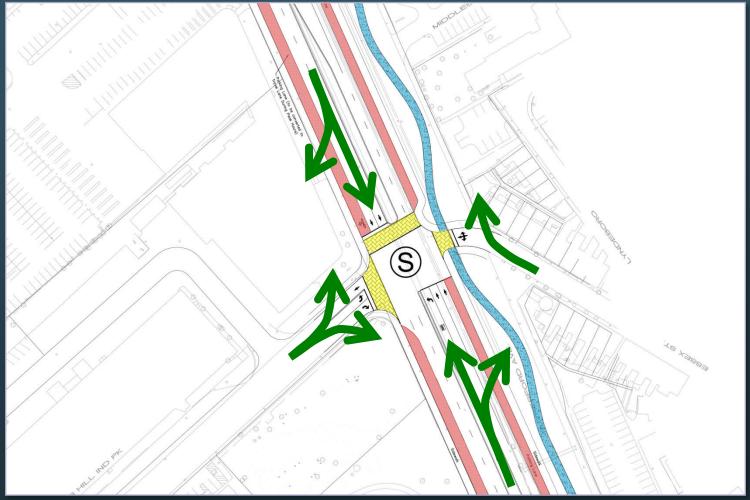




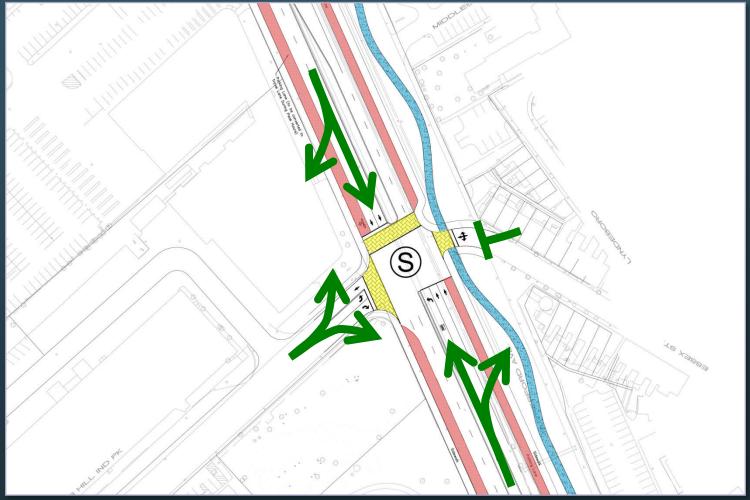
Option B: Essex Street Area (1)



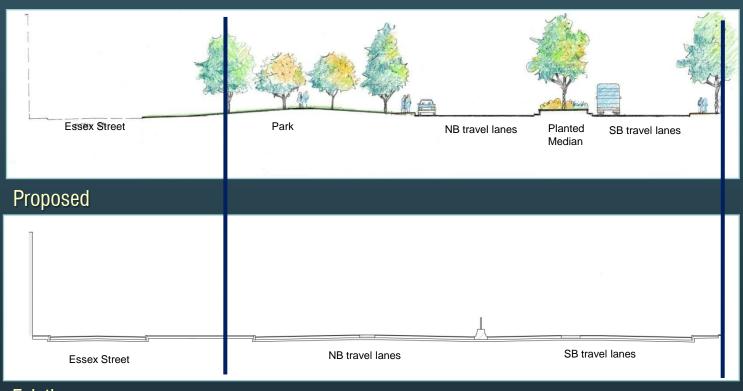
Option B: Essex Street Area (2)



Option B: Essex Street Area (3)



Option B: Street Cross Section at Essex St. Looking South



Existing



Option B — Potential Park Uses Tot Lots, Community Gardens,

Public Art, Seating Areas, Multi-use Path














Option B – Bike Path Design Precedents







Melnea Cass Bvd.



Option B – Bike Path Design Precedents








Portland, Oregon



Option B: Baldwin Street Area





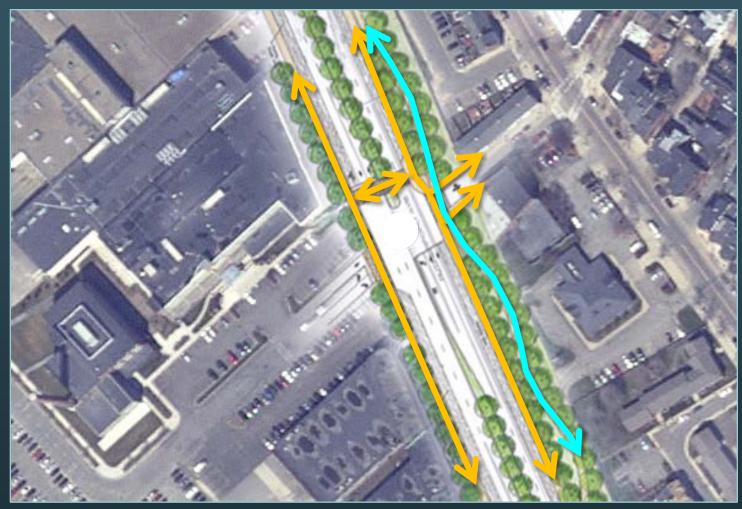
Option B: Baldwin Street Area

Pedestrian connection



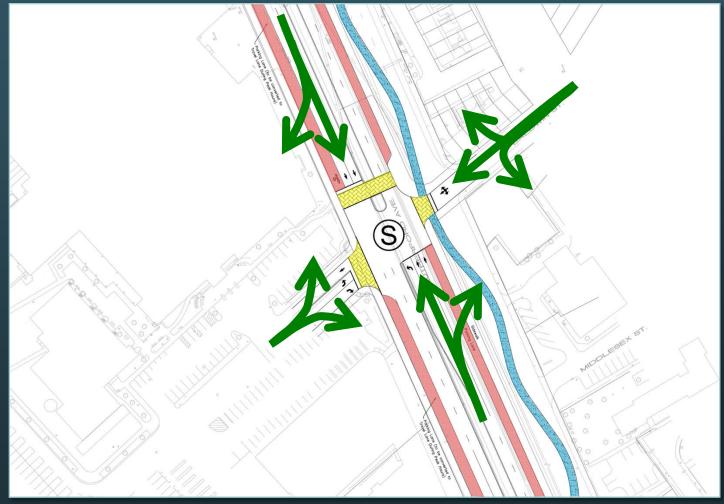
Bike connection



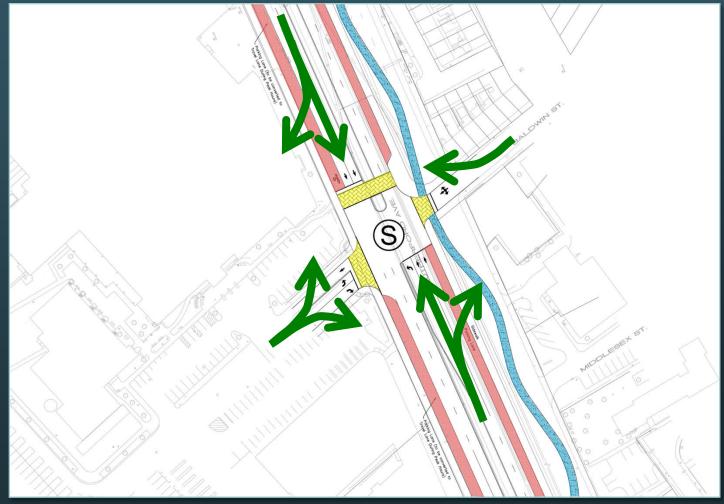




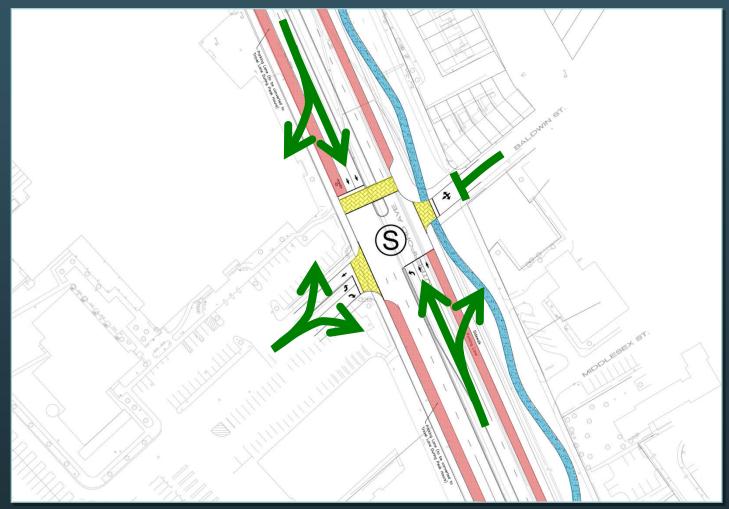
Option B: Baldwin Street Area (1)



Option B: Baldwin Street Area (2)



Option B: Baldwin Street Area (3)

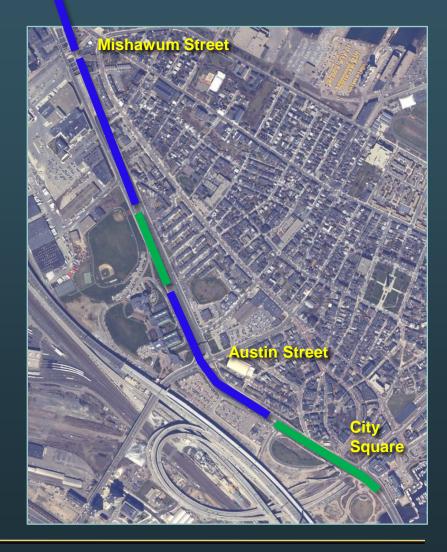


Option A: Retain Underpasses

Underpass
Segments

At Grade
Segments

Sullivan Square : Underpass Remains



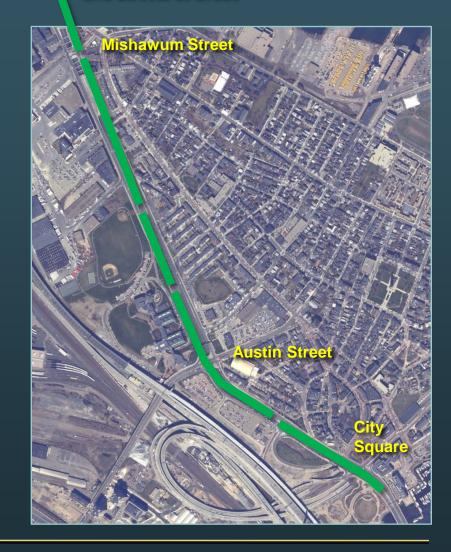


Option B: All At Grade

Underpass
Segments

At Grade
Segments

Sullivan Square : Underpass Removed and Streets at Grade





Mixed Options

Underpass
Segments

At Grade
Segments

Sullivan Square : Underpass Remains





Mixed Options

Underpass Segments

At Grade
Segments

Sullivan Square : Underpass Removed and Streets at Grade





Discussion

Austin Street Intersection





Community Meeting March 23, 2009

Presented by:

CITY OF BOSTON

Boston Transportation Department

Tetra Tech Rizzo
The Cecil Group
Brown, Richardson & Rowe



www.cityofboston.gov/transportation/rutherford/

